

# **REQUEST FOR PROPOSAL** FOR CONTRACTED SERVICES TO THE AMADOR RESOURCE CONSERVATION DISTRICT PREVITALI RANCHETTE ARCD - CALFIRE Ingress & Egress Project

January 2025

### **PROJECT TIMELINE:**

Milestone	Timeline	
Release request for proposal	January 15 <sup>th</sup> , 2025	
Pre-proposal Tour (contact ARCD Project Manager to RSVP by January 21 <sup>st</sup> , 3pm)	January 22 <sup>nd</sup> , 2025	
Proposals Due	January 28 <sup>th</sup> , 2025, 5pm	
Agreement Signed By	February 7 <sup>th</sup> , 2025	
Work Begins	ASAP (weather dependent)	
Contract Ends	March 1 <sup>st</sup> , 2025	

Proposals must be submitted electronically via email with the title "Previtali Ranchette ARCD - Ingress & Egress Project" to the **ARCD Project Manager**:

#### **Todd Bertwell**

*Natural Resource Project Manager, Amador Resource Conservation District* Cell phone: (209) 217-1147 Email Address: todd@amadorrcd.org

### Amador Resource Conservation District – REQUEST FOR PROPOSAL

Previtali Ranchette ARCD - CALFIRE Ingress & Egress Project If the ARCD Project Manager is unavailable, please contact the **Contract Forester**:

### **Ed Struffenegger**

Registered Professional Forester #2200 Cell phone: (209) 304-2045 Email Address: edstruff@volcano.net

### **INTRODUCTION:**

The Amador Resource Conservation District (ARCD) has received a grant from CalFire in which <u>all work must be</u> <u>completed no later than March 1<sup>st</sup>, 2025. The preference of the ARCD is that the work will start ASAP.</u>

The purpose of this Request for Proposal (RFP) is to solicit proposals to hire a Fuels Reduction Contractor in order to complete the herein described project.

#### **SCOPE OF WORK:**

**Proposed Action:** Vegetation in the project area includes a scattered conifer/oak/maple/buckeye/madrone overstory with an understory of smaller diameter trees, and numerous brush species, such as manzanita, coyote brush, willow, poison oak, and ceanothus. The objective of the treatment is to reduce surface and ladder fuels for improved ingress/egress to protect private property from a wildfire conflagration. The project area will not include grassy areas or areas where a Right of Entry (ROE) has not been received. Treatment will include 20 feet off the drivable surface on one or both sides of the road **or** until a fence line if the fence is less than 20 feet away from the road. Certification of completed work will be determined by ARCD staff and/or Contract Forester.

As of the date of this release of the RFP, the ARCD is in the process of obtaining all the required ROE's to accomplish the project on private roads. We anticipate that all private road ROE's will be obtained before the contract is awarded. This Project will NOT include any work for fire safe clearance work required by Public Resources Code 4291 of Government Code 51182 which is the full responsibility of each private property owner. The general project areas have been delineated on the attached map. Environmental clearances have been obtained for this project. Any sensitive areas that need to be avoided will be flagged by ARCD staff or Contract Forester prior to operations. A subsequent contract with an awarded contractor does not include a guarantee of treatment miles. If a private road ROE is not acquired by the ARCD, those acres associated with that parcel will not be included in treatment and shall not be invoiced.

## **PROJECT AREA & PRESCRIPTION FOR TREATMENT:**

Mileage was determined through geospatial analysis of the road segments to be treated. The project is located on public and private roads in Amador County, California.

Road Name	County or Private	Miles
Previtali Rd & Bosse Rd	County	0.79
Upper Previtali Rd	County	0.65
Ranchette Dr	Private	0.48
Ranchette Ct	Private	0.13
Carter Ln	Private	0.04
Butte View Ct	Private	0.21
Defender Grade Rd	County	0.53
Joyce Rd	County	0.43
Total		3.26

#### Roadways to be treated- up to 20' per side from the edge of the traveled road, or until a fence is reached:

Previtali Ranchette ARCD - CALFIRE Ingress & Egress Project

The prescription for treatment may include machine mastication on private roads, but not on county roads. The treatment area is 20' on one or both sides of the specified project roads as measured from the edge of the traveled surface, or until an intact fence is reached.

- Fuels to be treated include removal of ground fuels, brush, and small trees (up to 10" diameter at breast height) and pruning of ladder fuels (along the bole, at least 10' from ground level). Annuals such as grasses should not be targeted for treatment.
- Trees within the treatment area shall be cut flush at the ground level and all material shredded (chipped) and blown back as evenly as possible onto the treatment site. Chips cannot be blown into roadside ditches or other drainage structures.
- Limbs of trees shall be pruned along the bole vertically at least 10 feet from the ground level. Limbs overhanging the road shall be treated to allow for 15 feet of clearance. All pruned limbs must be removed/chipped.
- The treatment method on Previtali Rd, Upper Previtali Rd, and Bosse Rd, which are County public roads, includes the use of hand-held devices: chainsaws, pruners, pole saws and chippers (for shredding fuels within the treatment zone). Chipper and driven equipment shall not leave the drivable surface. On Ranchette Dr, Ranchette Ct, Carter Ln and Butte View Ct which are private roads, in addition to hand work as described above, mastication by rubber tired or tracked machines may also be utilized.
- Hazards include but are not limited to barbed wire fences, debris, dogs, snakes, poison oak, utility lines, water lines, waste disposal lines, property infrastructure, and vehicles.
- Traffic control will be required to warn vehicles of active fuels treatment operations; all traffic control and signs will be the responsibility of the Contractor and shall conform to Amador County requirements. Any road lane closures may require flagmen. No traffic control plans are required for this project, but traffic control measures will need to be addressed by all bidders in their proposals.
- Landscape vegetation may be retained depending on landowner preferences. Such retention designation will be noted with the use of plastic flagging.

**Identification of Protected Species or Other Critical Resources** With all environmentally sensitive areas, identification and avoidance during project implementation is important. If any sensitive resources are located during project implementation, the area shall be avoided until consultation with the appropriate agencies can review the situation. Known areas to be avoided/not treated will be designated prior to operations.

**PROPOSAL PRESENTATION:** Proposals shall reflect costs for the project based on a "*per mile*" basis per project. The Contractor may provide a different cost/mile rate for each road **or** provide a uniform price per mile for all road segments combined.

### Contractor Responsibilities include:

- Contractor will work cooperatively with the Project Manager, Contract Forester, Landowners, Amador Fire Safe Council (ARCD), and CalFire Representatives to ensure compliance with the guidelines, conditions, and criteria of the grant.
- Contractor will include enough layout time and supervision time in the proposal to assure public safety and compliance with ARCD requirements.
- Contractors will include full-time hours worked and number of crew members engaged in project work with each invoice.
- Contactor will retain area/vegetation designated for retention or protection.
- Contractor will be responsible for the crew's safety and sanitation needs.

## Amador Resource Conservation District – REQUEST FOR PROPOSAL

Previtali Ranchette ARCD - CALFIRE Ingress & Egress Project

- Contractor will be responsible for ensuring protection of structures, property improvements, power lines and other utilities.
- Residual trees will be protected from skin ups and damage while Contractor determines and implements the treatment of trees and brush within the project area.
- Contractor will be responsible for implementing fire risk mitigations measures. Contractor must abide by all fire prevention rules. This includes all provisions listed in Public Resources Code 4427-4442, which establishes minimum standards for fire tools to be on-site. Contractor will be prohibited from working during extreme fire hazard periods, which include "Red Flag Warning" days established by the National Weather Service and CalFire, and/or other days determined by ARCD to be high fire hazard days.
- All traffic control and signs will be the responsibility of the Contractor.

## **PROPOSAL FORMAT:** A qualifying proposal must address all of the following items:

Proposal shall be submitted as a single digital document (preferred in .pdf format), emailed to Todd Bertwelltodd@amadorrcd.org

- 1. <u>Cover Sheet</u> with the following contact information:
  - a. Title of Proposal, Name and Address of Firm, Contact person, Phone Numbers (landline and cellular), Email Address and Fax Number, as applicable.
- 2. <u>Understanding of the Project</u>: The Contractor shall provide a brief response that demonstrates an understanding of the fuels treatment within the project area that clearly describes his or her ability to reduce hazardous fuel loads in the project locations. This should include a statement of how the proposal will perform the necessary services for each section that is being bid on. The Proposal shall state the estimated production rate/day as well as the estimated start date and end date of the work.
- 3. <u>Equipment and Objectives:</u> The Contractor will also provide a description of equipment to be used in accomplishing the contract and describe how the equipment will achieve treatment objectives.
- 4. <u>Qualifications of Key Personnel</u>: The Contractor shall provide the names of the key people who will be working on this project, their role in the project, and a synopsis of their experience relevant to these roles. Expertise in prior fuels reduction work is highly desirable.
- 5. <u>References:</u> The Contractor shall provide a minimum of three (3) references from similar or related projects, including an appropriate contact name, telephone number and email address (if available) and location and address of previous projects.
- 6. <u>Cost Proposal:</u> The Contractor shall provide **a per mile cost** that covers all work and responsibilities described in the Project Description and Scope of Work.
- 7. <u>Driving Record and Insurance:</u> Contractor must maintain a valid driver's license. The successful applicant must provide proof of current auto, liability, and workers' compensation insurance upon award of the contract.
  - Automobile Liability Insurance of not less than \$500,000 is required in the event motor vehicles are used by the Contractor. One million dollars (\$1,000,000) per accident for bodily injury and property damage combined single limit.
  - Workers Compensation coverage: Contractor shall maintain workers' compensation insurance for all of its employees during the life of the project.
  - Commercial General Liability Insurance of not less than Two Million dollars (\$2,000,000) combined single limit per occurrence for personal injury liability, bodily injury and property damage. Two million dollars (\$2,000,000) aggregate.

### Amador Resource Conservation District – REQUEST FOR PROPOSAL

Previtali Ranchette ARCD - CALFIRE Ingress & Egress Project

## CONTRACTOR PROPOSAL SUBMISSION:

Proposal package shall be received by ARCD no later than January 28<sup>th</sup> 2025, 5pm to Todd Bertwell at todd@amadorrcd.org

Address any questions to Todd Bertwell (209) 217-1147, todd@amadorrcd.org or Ed Struffenegger (209) 304-2045, edstruff@volcano.net

### **PAYMENT:**

The ARCD shall make payment to the Contractor within 30 days of the ARCD receipt of an acceptable invoice. <u>Payment will be based on actual/measured treated miles.</u> In order to receive reimbursement under the described Project, the Contractor shall provide an "Invoice for Services" detailing services performed by task and actual costs.

All Invoices and Correspondence pertaining to this contract shall contain: "Manzanita Meadowlark ARCD - Ingress & Egress CalFire Project" in the heading.

- <u>Rates</u>: In consideration of Contractor's fulfillment of the promised work, the ARCD shall pay Contractors at a Per Mile Rate accepted and authorized by the ARCD based on actual/measured treated miles.
- <u>Documentation</u>: Contractors will include full-time hours worked and number of crew members engaged in project work on each invoice. This information will be provided on a "Jobs Reporting Form" supplied by the ARCD.
- Expenses: No travel or other expenses will be reimbursed by ARCD.
- <u>Budget Contingency Clause:</u> If funding is reduced or deleted for purposes of this program or if project area is decreased due to not receiving Rights of Entry, the ARCD shall have the option to either cancel this Agreement with no liability occurring to the ARCD or offer an agreement amendment to Contractor to reflect the reduced amount.

#### **NONDISCRIMINATION:**

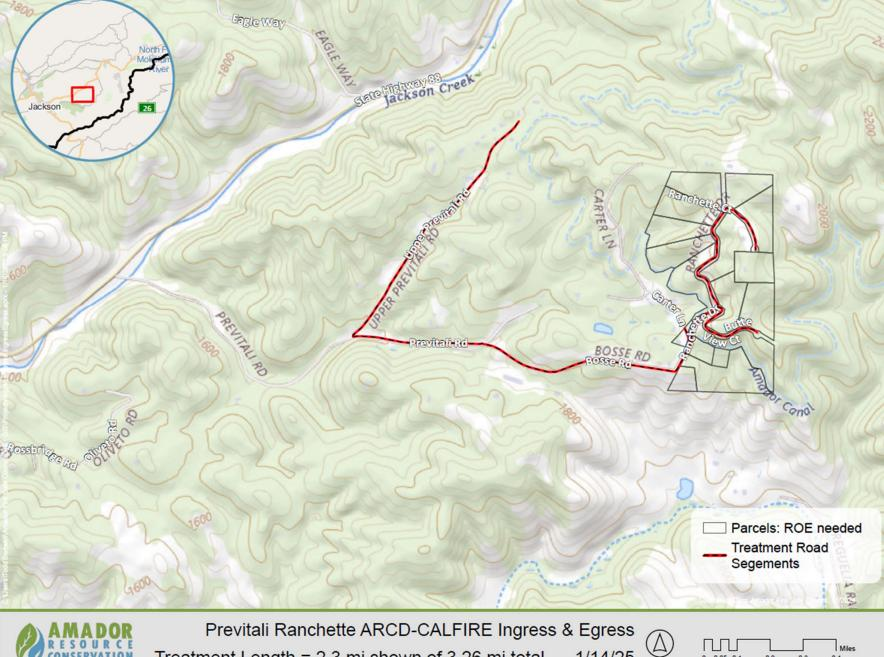
The activities conducted under this agreement will be in compliance with the nondiscrimination provisions contained in Titles VI and VII of the Civil Rights Act of 1964, as amended; the Civil Rights Restoration Act of 1987 (Public Law 100-259); and other nondiscrimination statutes: namely, Section 504 of the Rehabilitation Act of 1973, Title IX of the Education Amendments of 1972, the Age Discrimination Act of 1975, and the Americans with Disabilities Act of 1990. They will also be in accordance with regulations of the Secretary of Agriculture (7CFR-15, Subparts A & B), which provide that no person in the United States shall on the grounds of race, color, national origin, gender, religion, marital or family status, be excluded from participation in, be denied the benefits of, or be otherwise subjected to discrimination under any program or activity receiving federal financial assistance from the U.S. Department of Agriculture or any agency thereof.

The views and conclusions contained in this document are those of the authors and should not be interpreted as representing the opinions or policies of the California Fire Safe Council or the U.S. Government. Mention of trade names or commercial products does not constitute their endorsement by the U.S. Government.

#### MAP:

Project Maps are available on the Amador Resource Conservation District Website—www.amadorrcd.org The georeferenced maps allow for import into applications such as Avenza.

Amador Resource Conservation District – REQUEST FOR PROPOSAL Previtali Ranchette ARCD - CALFIRE Ingress & Egress Project



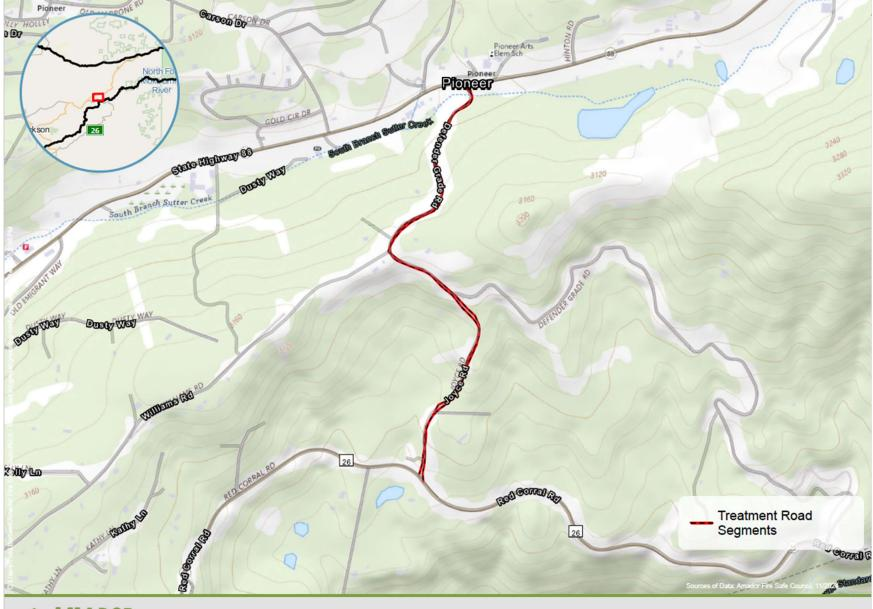
10

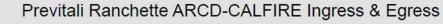
Treatment Length = 2.3 mi shown of 3.26 mi total 1/14/25

Miles 0 0.05 0.1 0.2 0.3 0.4

Page **6** of **7** 

Amador Resource Conservation District – REQUEST FOR PROPOSAL Previtali Ranchette ARCD - CALFIRE Ingress & Egress Project







Defender Grade segment treatment length = 0.96 mi shown of 3.26 mi total

